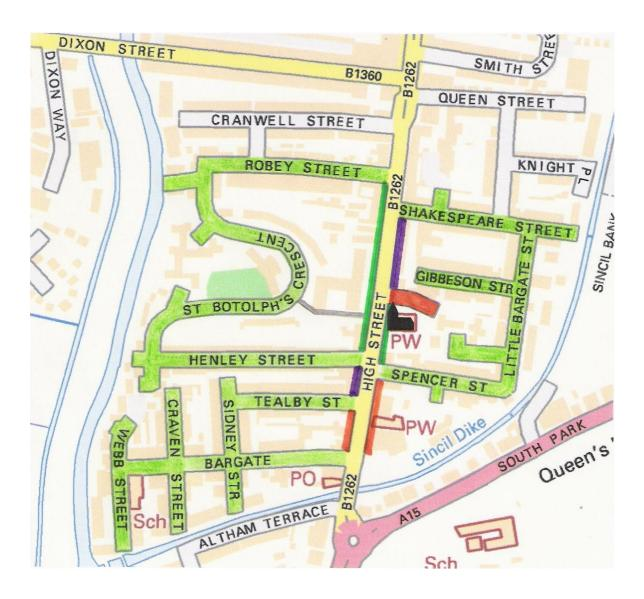
# St. Botolph-by-Bargate, LINCOLN (High Street)

Address: HIGH STREET (between Shakespeare Street & Spencer Street)

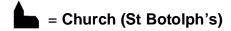
(The Church is located at the southern end of the High Street near to South Common / St Catherine's Roundabout)

Postcode: LN5 8BD Grid Ref: SK 972 698



(Page 1 of 3)

# Map Key



### Parking Key

#### **Green = Street Parking (Unlimited / No Time Limit)**

High Street - Outside Church (between Featherby Place & Spencer Street)
High Street - Opposite Church (between Henley Street & Robey Street)

Spencer Street

Little Bargate

Gibbeson Street

Shakespeare Street

Bargate

Sidney Street

Craven Street

**Tealby Street** 

Henley Street

St Botolph's Crescent (footpath through to High Street / St Botolph's Church)

Robey Street

#### Purple = Street Parking (Limited to 1 hour, Mon-Sat, 8am-6pm)

High Street (between Tealby Street & Henley Street)

High Street (between Shakespeare Street & Featherby Place)

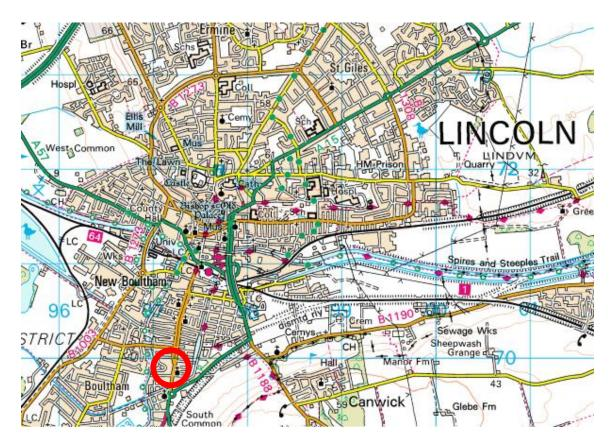
## Red/Orange = $\underline{NO}$ Parking

Featherby Street

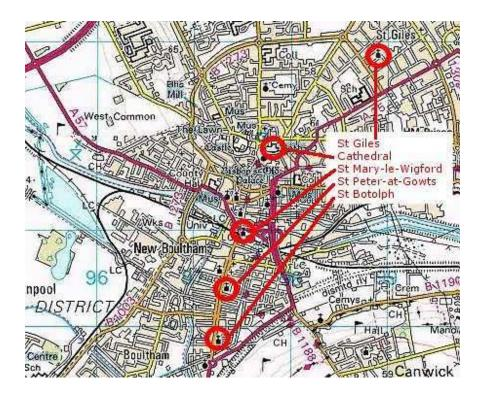
High Street (between St Catherine's Roundabout & Tealby Street)

High Street (between St Catherine's Roundabout & Spencer Street)

(Page 2 of 3)



O St. Botolph's Church. (Lincoln High Street, LN5 8JP)



(Page 3 of 3)